2020

Stewardship Season Recap



48 "Waterway Stewards"



The Stewardship Crew



18 WWT Participants



~17 Projects

MALICITES MALISEET

Se John Blar

- -

Chain of Pondsy, Dead River Access Davis Park Access Mansonville Kiosk Present Control Park Access Mansonville Kiosk

Red Damwassau Paper Mill Dam

Véter

McCasland Bridge North Branch Cascades

NAC

Til lot

PIXAMBK

LGONQUIN

Seperator Rapic

BORDONS

Portland

WAWEN

ATLANTIQUI

15 Funding Sources

STEWARDSHIP CREW								PROJECT	the star day day day	a to the too to the too			1. 1. 1. 1. 1. 1.		
Project (*=WWT)	Funding status	Pre-season planning	Pre season Projects	(Trainings, North Branch Privy	Trainings, Missisquei Projects	Lamofile Accoun Campaiba/SCA Steps/	Ruthegan Hut/North Branch Dead	Repidly/McCauland Bridge Carry/Forms&Field CarrysRe	Upper Amma/SCA Steps	CT River Steps/Worth Branch Dead	Dead River	Grand Fails	End of Season		Total
Week	1		1		1	2				6	7	8	9 I		
Daila		3	20		5	5 /		2	5 3	5	5	5 1	6	1 20	
	fetter	Bough extintaine. Plac 40 hrs time st/ crew linder		Chid Talo Mill Staps (2), Priny Build-Install (2) Other Trainings	Richford Steps, Doe Campelie work, 2] Ownloak Stage	LIPT Comparts Infrastructure, SCA removeable steps	THE	Trull work, stone utept, erosion control on Wrstig. Possible campaits on Lower Sanigac?		New access tamp at seven Islands, work along carties	Dead River Access (2) Portage trail (3)		Travel (1) Waitsfield Wrap Up (2)		
ncome			-				_		-	-	1.0			1 Participation of the	
Individual Constions										-	5 500.00	0		\$ 2,000.00	PS 2,500.0
Qualment Donartions	-	-	-								-		-		
Grants	-	-	-	-				-	-		-		1.0		
Maine High Reaks							5 620.00		-	\$ 2,700.00		5 1,500.00	\$ 180.00		\$ 5,000.0
Tillotton-Value Chain		\$ 4,000.00		-			-	-			-	1		\$ 2,000.00 \$ 2,000.00	
Tilloteon Local WY Parks		-					-	-	5 2,000.00	-	-	-		\$ 2,000.00	A,000.0
Davia Construction Fund	Not Eightin in 2020	-		-						-	-			1	
Maine Dutdoor Heritage Fund	HOC DIGIDINI IN 2020		-	-			5 4,947.53		-	\$ 3,452.47	1				5 7,700.0
Saranac Lake 46ers		1	1			1	a 4,447,558		-	-44.4.94.747				1	R
VT BGS		1	1				1		1	-	1	-	-	1	R
Li Beat ACA Club Fostered Stewarthhip Grant		1	1				1	\$. 500.00	1		1	-		1	500.0
RarVT		1								-	1				R
American Whitewater?						1		-	1	-	1				R .
Vermont Watershed Grant			1			5 1,000,00	1	-	1	-	1			\$ 4,000,00	5,000.0
VT Recreational Trails Program			1				1		1		1	1	1		P
NH BTP					0	1	1	1	1		1		1	12	P
Maine RTP				1	0	1	1	1	1		5 6,700,00	5 6,700.00		12	S 11,400.0
Patagonia				1				1		-					15
Weyerbauer				1				1		1					N
Fields Pond				1				1							P5 -
MH Charitable Foundation Upper CT Mitigation &	Enhancement Fund							1	5 4,000.00				\$ 2,000.00		5 6.000.0
Lake Champlain Basin Program Ed/Outroach Gran		\$ 796.0	D	\$ 796.0	0	5 2,555.00		\$ 4,950.00					\$ 682.00	\$ 200.00	S 9.475 B
Contracto										1			1	1.	Fs
Vermont River Consensancy				\$ 1,413.9	5 5 750.00	\$ 450.00	\$ 365.66	1		1					S 3,580.0
Upper Missisquol & Trout Rivers Wild and Scenic	Corregittee				\$ 4,772.17					-					S 4,772.1
VTFW								-		5 680.21					5 mil.2
WWITEees							\$ 35.00	\$ 180.00							S 695.0
Inkind									\$ 1,000.00		\$ 1,000.00			the second second	5 3,000.0
Total income		R 4,735.00	1	P\$ 2,609.9	5 5 5,522.17	A,005.00	5,509.39	5,430.80	7,120.00	7,052.70	8 8,120.00	9,120.00	2,162.00	10,200.00	PS 73,006.0
		-		-			-	-		-	-	-	-	-	-
Experies									1.0		1.0		1.0		
Stewardship Director	A Contractor of the second	\$ 5,403.51		\$ 1,150.0										\$ 5,408.58	
Field Coardinator	See Crew Costs and Rates	\$ 767.54		\$ 767.5			5 767.50								5 8,185.58
interna (I)	Texture:	4		\$ 1,265.0			5 1,265.85								5 12,152.0 5 2,176.9
Travel	-34(min	\$ 336.0		\$ 226.0										-	5 2,175.9 5 8,275.4
Materials	P	-		\$ 500.0											5 3,262.58
	Ŷ		1		20100	100.00	aur.50	4 ALC.50	a 447.50	4 adr.30	4 446.35	S 110.00			5 110.0
Equipment	1		1	-	1		1			-		a 110.00		1	R 1100
Other	Ŷ		1						1	\$ 500.00		1	-		
	-	S 6,507.00		PS 4,410.2	A67151	P5 1,063.08	FS 4,641.73	R 1548.98	P5 3,421.00			PS 7,766.58	R 1000	PS 5,400.58	E 16 161 0
Total Direct Expenses Indirect expenses	20% rate	5 1.807.40		S 802.0			\$ 92M.IS							5 1.000.77	
Reverse expenses	34/6 (212	\$ 7,808.40		5 5,292.2			\$ 5,570.08							\$ 6,484.28	
Net		5 (3.012.4		5 (2,682.)										1 \$ 3,715.77	

North Branch Privy



ADA Accessible Privy For North Branch Cascades Trail, Worcester, VT Partnership with Vermont River Conservancy



Davis Park Access







Davis Park Access



Riverside Gathering Space



Appreciating Richford



Lamoille River Paddlers' Trail



Campsite privy



"Talc Mill" Access



Forest to Field Campsite




Seperator Rapids Carry



Upper Ammonoosuc Carries



Brooklin St Dam Carry



Geogrid Application






North Branch Dead



Chain of Pond Dam Carry





Lower Ledge Falls Carry











Grand Falls



Dead River Access














Island of The Giants Campsite















Removal



New footings




New stringers



















GIS Interns



"Special Projects" Intern



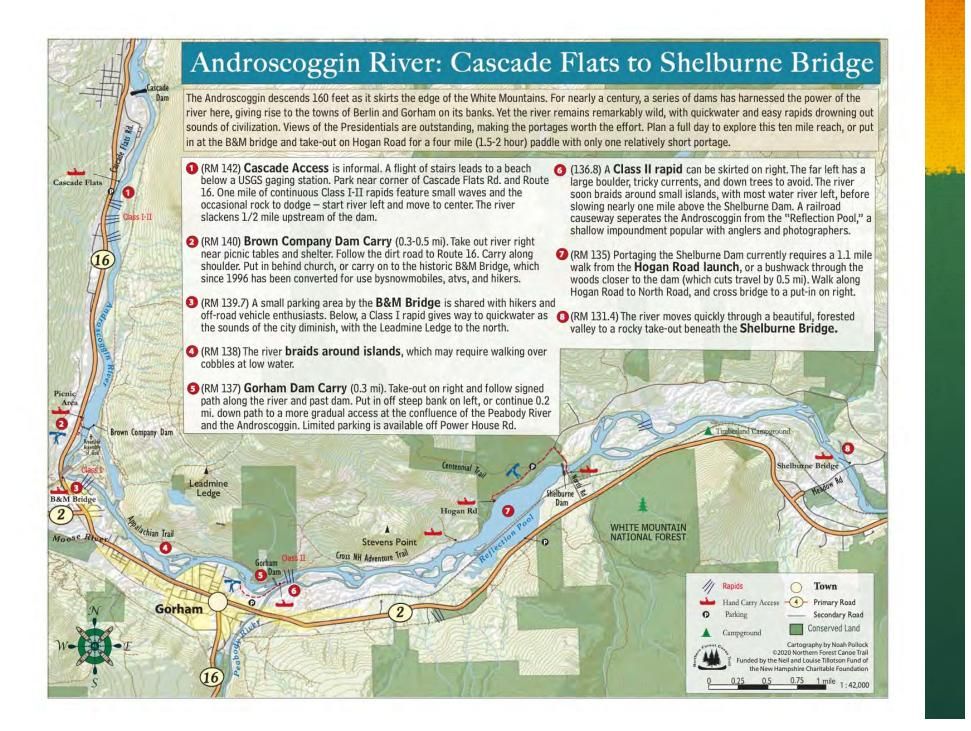
Projects

Maps and Itineraries

- Upper Missisquoi
- Black River (2)
- Barton River (1)
- Aziscohos Lake
- NEK Ponds
- Androscoggin (2)


Videos


- Upper Missisquoi
- Black/Barton River
- Androscoggin
- Eagle Point
- Marion River Trip
- Rangeley Lake
- High Peaks Alliance





Samsonville Dam Remains









par des colons par des colons que des territoire s l'exploitation d'une éco t forestière. Cette région

Inite de son histoire - de roches et ros, de personnes et de plantes forces naturelles et conomiques 1. Ce sentier fluvial parcourt 90 ans de presence humaine is l'etablissement d'une document bististance. l'exploration de utritoire, ent industie et l'instauration altiques de conservation - tout en nit aux pagavaus une experience

the Northern Forest Canoe Trail

g anome Nutive American travel routes, here forest Cance Traip passes through these Soundeed by European settlers and the lotted examines. The land speaks of its heatopand runn, people and plants, of natural and c foress at play. The Trait traveness 10,000 for, through wars, industrial development and foot, which offering paddlers an unequalid



bies d'eau du NFCT T parcourt 22 rivières et petitis d'eau, traverse 56 lacs et étangs d'une douzaine de bassins (s alors qu'il traverse le territoire m connu sous le nom de Forest. Sentem forest gent Cance fuil traverse 32 rives

the Northane Forest Creed Cancer Tail Versence A parce though an area known at the second through a second through a thread through a second through a thread through a second through a thread thr



Le Canton de Potton s'étend des montagnes Vertes à l'ouest au lac Memphrémagog à l'est et autrefois, faisait partie du territoire abénaki. Au XVIII ième siècle, les Loyalistes colonisent la région, suivis par les Britanniques, les Canadiens-français et plus récemment par de nombreuses communautés culturelles dont on souligne l'apport chaque été, lors du Festival multiculturel.

Depuis quelques années, des organismes de conservation canadiens et américains ont entrepris une action transfrontalière afin de préserver la qualité des eaux et des écosystèmes, et de sauvegarder la biodiversité des espèces.

NFCT est un organisme à but non lucratif al appuie sur ses microhiese et travaille avec continuentés et les bénévoles pour gérer oute din arcelle rappelle et célèbre oute din arcelle rappelle et célèbre oute et l'i The Township of Potton spreads between the Green Mountains and Lake Memphremagog and was formerly part of Abenaki territory. In the 18th century, Loyalists colonized the region, followed by British, French Canadians and more recently by numerous cultural communities whose contribution to the development of the township is celebrated every year at the Potton multicultural festival.

In past years, Canadian and American conservation organizations have launched joint initiatives to preserve the quality of our water and ecosystems and to safeguard the genetic diversity of species.

The Northern Forest Conce Trail is a nonperifit, contended based organization working with community groups and volunteers to manage the route as at Turing syminder and celebration of

La carente de l'Bischiner
La carente de l'Bischiner
Cette caverne, creusée de main d
Ki sur une lle du la Kemephérimage
rénge d'un cétèbre contrebandu
Kinner, qui y cachait sen butin.
Mis manwalt carent on as linds fondo at
Abord of Lia Kempherimage au the hid
sort situ kempherimage au the hid
sort situ kempherimage au the hid
sort situ kempherimage au the hid

Cange sonde Robert J. Jersey fit construine et grange en sgit au coeur du villag II ne reste piùs que 7 gran voi de o type au Quebo Duod fan



event versike hat here i soon i had en sporte is i hierer hen per vin sig is altrastier i socke kenn soon. Render i das dies i naam sterkense aan der minger die sams per is das soon das soon as in televele van der die die date voor is in televel dat averander wie alterspinning is die is date voor is ofte herer van die der period bester voor of statiet herer van die der period bester voor of statiet herer van die der period bester voor of statiet herer van die der period bester voor of statiet herer van die der period bester voor of statiet herer van die der period bester voor of statiet herer voor of statiet herer voor die der period bester voor of statiet herer voor die der period bester voor of statiet herer voor die der period bester voor of statiet herer voor die der period bester voor of statiet herer voor die der period bester voor of statiet herer voor die der period bester voor of statiet herer voor die der period bester voor of statiet herer voor die der period bester voor of statiet herer voor die der period bester voor of statiet herer voor die der period bester voor of statiet herer voo

species of the species species of the species and the species of the result of the species and the species of the result of the species and the species of the species of the species species and the species of the species CR.



2021 Projects in the pipeline

- North Branch Cascades Tables, Benches, Privy?
- Union Falls Campsites
- Imperial Mills Dam Portage
- Troy River Access
- Clyde River Carries
- Nulhegan Pond Access
- Samuel Benton Campsite Conservation & Rehab
- Long Pond/Brassua Lake Campsites
- Grand Falls phase II
- Samsonville Dam Removal?

- Three Map Reprints
- Trail Ap

How do you want to get involved in 2021?